

1434

51

U.P.R.N.....

To be brought under the provisions of the REAL PROPERTY ORDINANCE

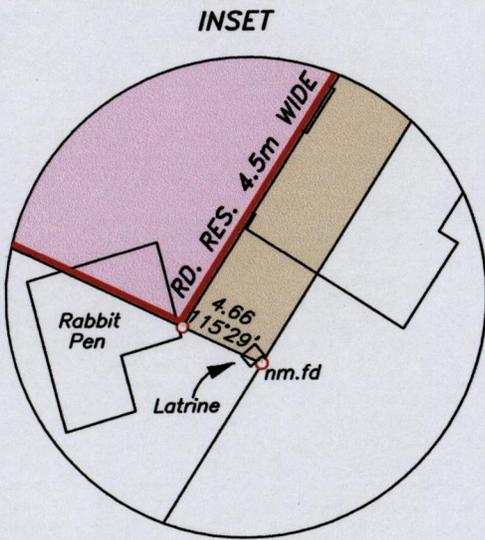
Cadastral Sheet 1.17.G 2G/1/d

Ward of Tobago Parish of St. Andrew

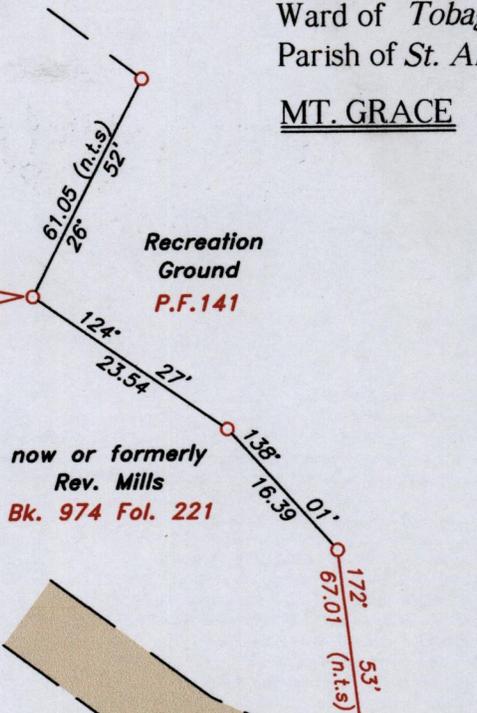
MT. GRACE

Process ID # 56359


U.T.M Coordinates N-1239652 E- 747384



SCALE 1:400



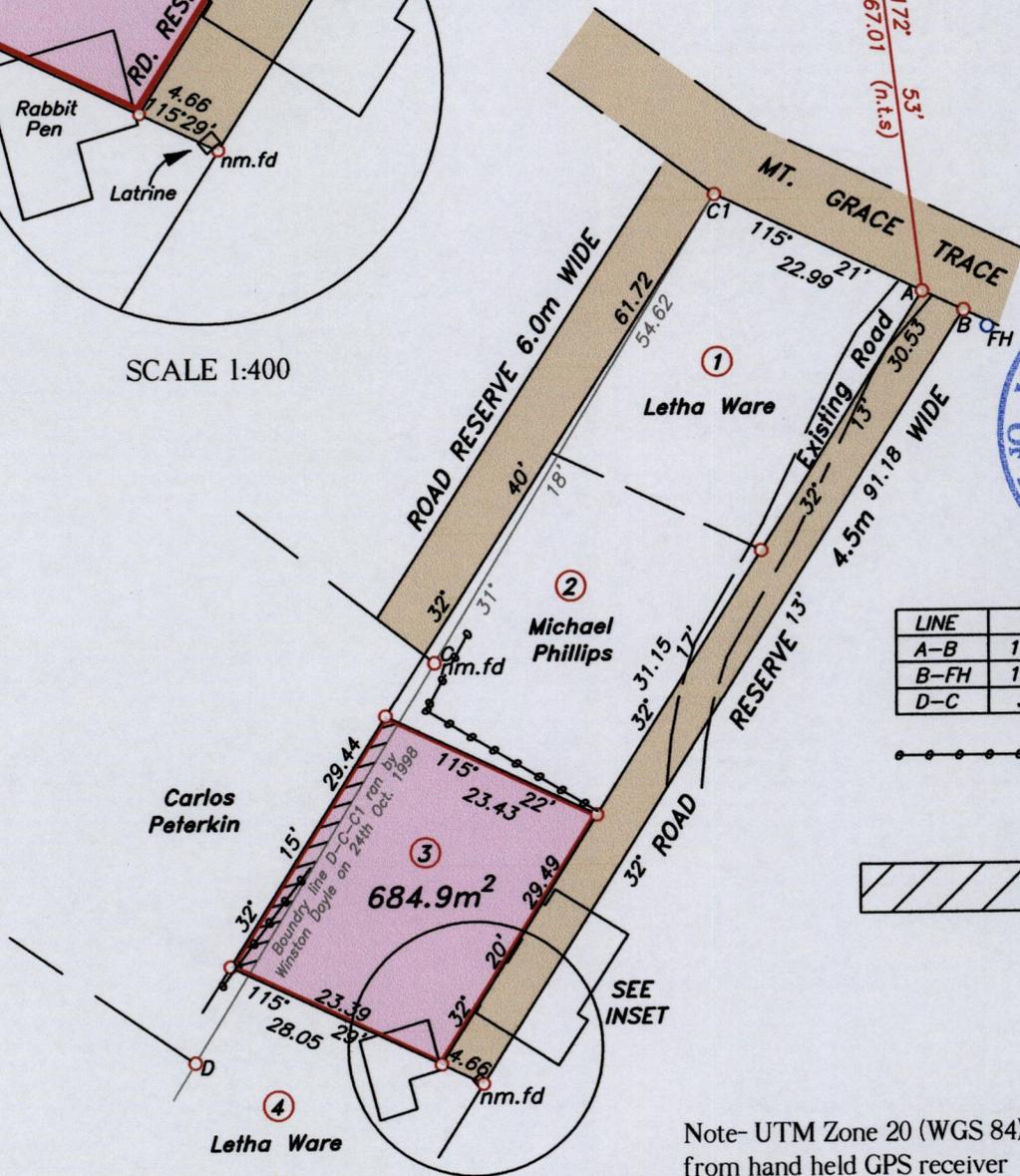
now or formerly Rev. Mills Bk. 974 Fol. 221



LINE	AZIMUTH	DISTANCE
A-B	115° 05'	4.56
B-FH	124° 39'	2.91
D-C	31° 18'	46.63

Legend: Wire Fence, FH - Fire Hydrant

Area of Encroachment = 50.5m²



Note- UTM Zone 20 (WGS 84) Coordinates obtained from hand held GPS receiver

+ 6.00m

Approved [Signature] Director of Surveys 2012-9-14



SCALE 1:750

Denotes iron found, except otherwise stated.

Bearings are grid based on solar observations

Distances are in metres

PLAN of a parcel of land coloured pink in the Ward of Tobago Containing six hundred and eighty four point nine square metres. Surveyed by me, with due authority on 25th November 2011 for James Frank

In accordance with Regulation 25 (1) of the Land Surveyors' Regulations 1998, I certify that this plan is correct.

Checked by [Signature] Entered

[Signature] 15th December 2011

Trinidad & Tobago Land Surveyor..... 2011.

Path: \\aasl-server\2011survey\1069\ frank.dwg