


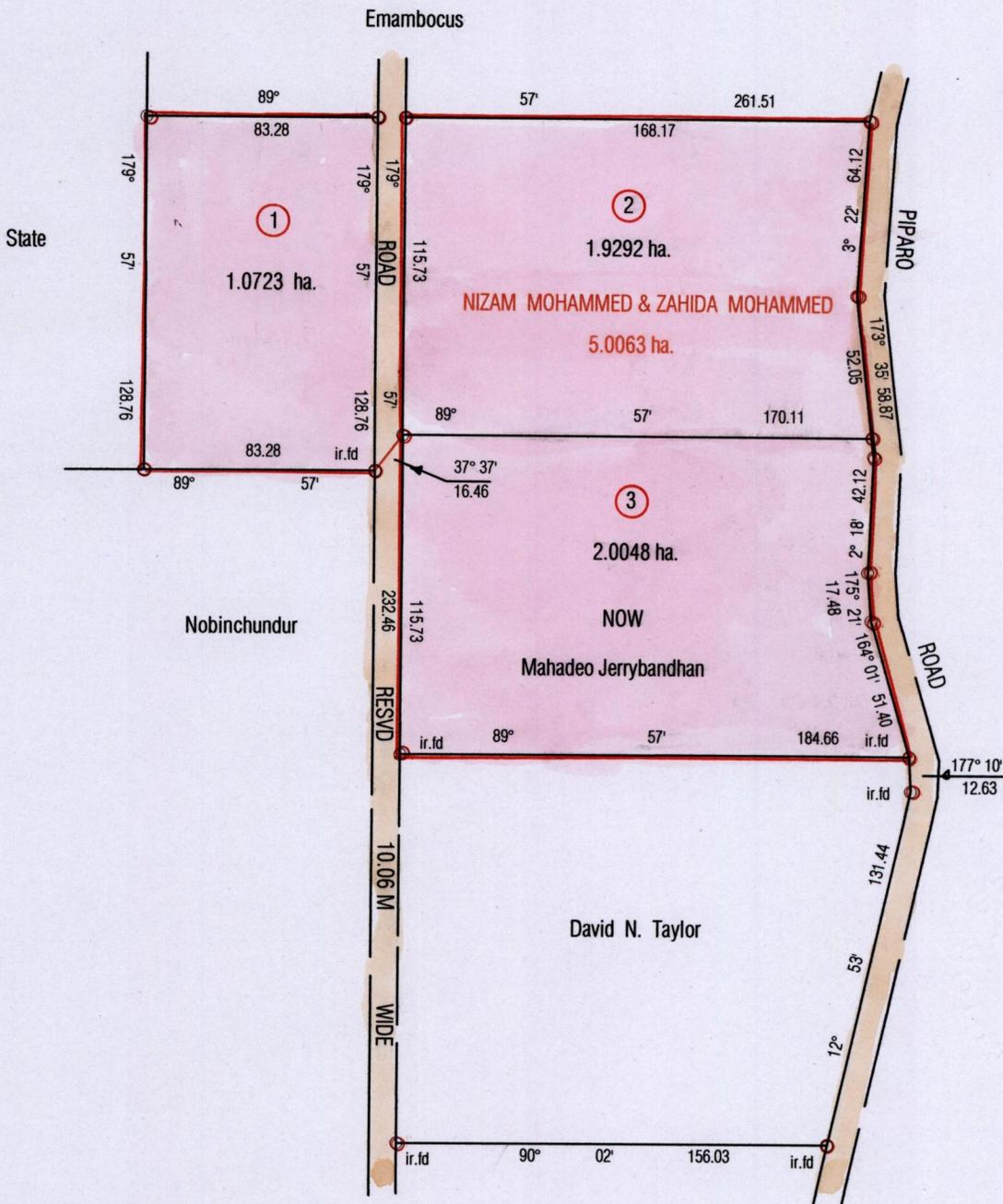
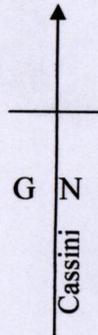
1358 1358/112 112

R.P.O Vol. 16 Fol 603

C.T Vol. 2857 Fol. 99

Ward of Point a Pierre  
County of Victoria  
Cadastral Sheet D 24 A  $\frac{44 E}{3/d}$

Bk. 255 Fol. 44



Bearings are Cassini Grid based on Solar obs.

○ Denotes iron put except otherwise stated

Approved

Director of Surveys 2006.05

Scale 1: 2500

Note: To obtain compass bearings add/subtract minutes

Distances are in metres

PLAN of 3 Parcels of land coloured pink in the Ward of Point a Pierre  
Containing together five point zero zero six three hectares  
Surveyed by me, with due authority, In March 2005

In accordance with Regulation 25 (1) of the Land Surveyors' Regulations 1998 I  
certify that this plan is correct.

Checked by

Entered ..... Trinidad and Tobago Land Surveyor ..... 2005