

7.50

L. and S.—53

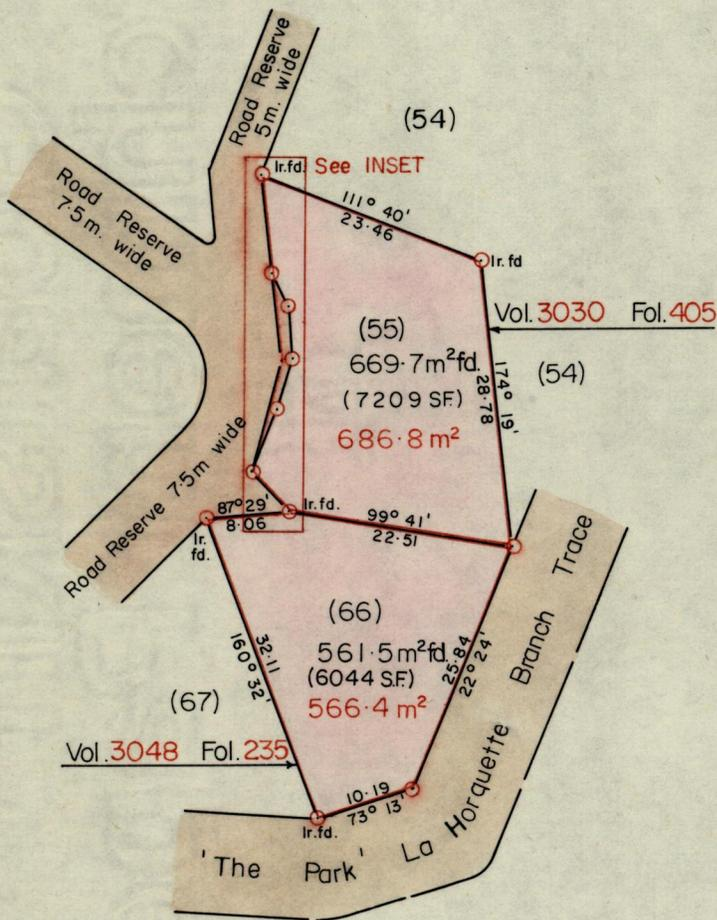
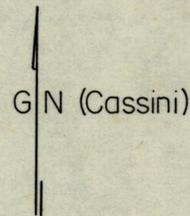
No 123599

Cadastral Sheet  $\frac{12F}{2/d_c}$  (A. 19. C)

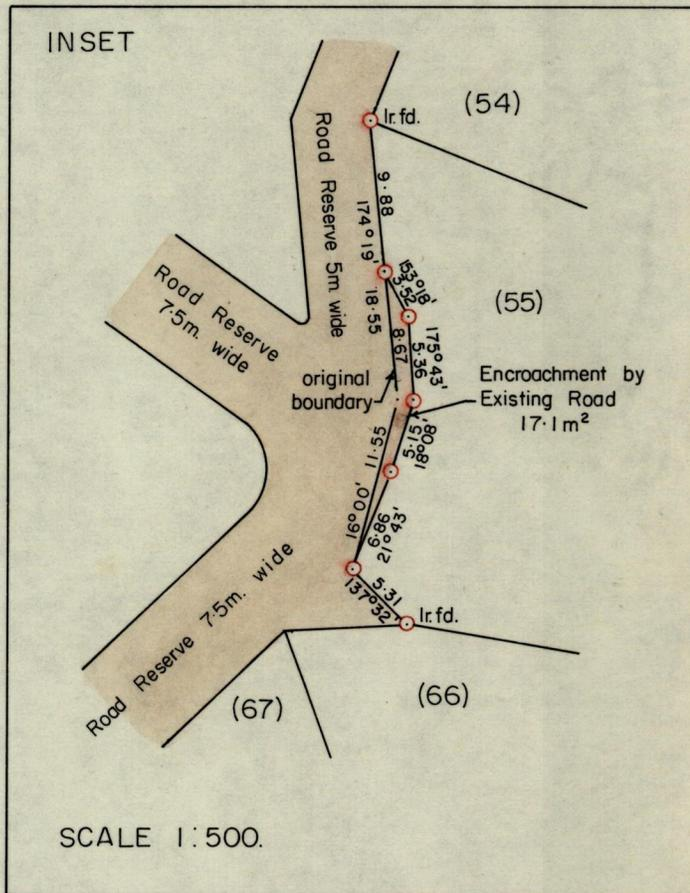
Ward of Diego Martin

County of St. George

R.P.O Vol. 50 Fol. 293



Reference:  
Plan R.H.30



Original Plan see R.H. 30

SCALE 1:750.

○ Denotes Iron put unless otherwise stated.

and

Note: To obtain compass bearing subtract 5 minutes Distances are in METRES.

PLAN of 2 Parcels of land coloured pink in the ward of Diego Martin

Containing together one thousand two hundred and thirty-one point two square metres.

Resurveyed by me, with due authority, in May 1988 for Lynette Welch.

NOTED IN R.H. 30

97/07/29

*Paul W. Williams*

Y.B.

Land Surveyor, Trinidad..... 25/..... P.S./..... 19.8.8

G.P., Tr./To. -1399-40,000- /83